BUCKINGHAMSHIRE WATERMILLS

BUCKINGHAMSHIRE COUNTY MUSEUM ARCHAEOLOGICAL GROUP

The object of this gazetteer is to present an overall view of the former distribution of watermills in Buckinghamshire. A gazetteer of windmill sites has already been published in Recs. Bucks 20 (1978), 516-524. Many people have had a hand in its compilation and, to achieve consistency, the compilers sought to answer three specific questions about each modern civil parish in the county:

- 1. Was there ever a watermill, or mills, in this parish?
- 2. Where were they?
- 3. When were they operating?

The gazetteer is based on a search of relatively accessible sources including maps, local and county histories, field names, etc., and, whilst it is thought that the majority of mills have been identified, it will be apparent that there is much scope for further research. The modern county of Buckinghamshire has been studied and parishes transferred to adjacent counties, including Eton, Horton, Linslade, Slough and Wraysbury are excluded. The first of the three maps (Fig. 1) which accompany the gazetteer shows the overall distribution of watermills plotted by modern civil parish. The larger-scale maps of the north and south of the county (Figs. 2 and 3) show the actual number of mills in each parish and their siting, with the exception of the unlocated category 3 mills (see below) whose presence is indicated by a square.

Mill sites have been grouped into four categories as follows:

- Site of mill identifiable to an eight-figure national grid reference, by authority of an Ordnance Survey map and occasionally of extant remains.
- 2. Mill location known with reasonable

accuracy from maps other than those of the Ordnance Survey, or from documentary sources, occasionally supported by extant remains or field names.

- 3. Mill known to exist in parish from documentary evidence (excepting Domesday), but location on the ground not known.
- Probable watermill site deduced from field name or field observation, or combination of both.

In view of the difficulty of demonstrating continuity of site between mills recorded in Domesday Book and later mills, and also the vagaries of the Domesday record (Darby 1977, 270-275), the Domesday mills are separately listed beneath each parish entry. remains, however, an element of presumption concerning continuity of site. Where, for example, there is but one mill in a parish in the fourteenth century and only one mill is referred to in the eighteenth century, site continuity has been assumed in view of the capital investment required for the construction of leats, ponds, That this assumption may occasionally prove erroneous has been demonstrated by excavation of a mill at Caldecotte, Bow Brickhill (Petchey 1981) which produced no structural evidence earlier than the eighteenth century despite there being evidence for a mediaeval mill in the parish. In this instance two mill sites are presumed to have existed.

The second column of the gazetteer gives a museum reference number where further detail relevant to each entry is filed. The dates given in the two final columns are the earliest and latest dates at which a mill is known to have been working on that site utilising water power, but do not necessarily cover its complete working life and it is here that further local research would be particularly useful.

From the mid-nineteenth century many watermills utilised steam power. Kelly's Directory from 1883 onwards conveniently records which corn mills used steam power, and the advent of steam has normally been given as the terminal date for water-powered operations at these mills. For paper mills on the Wye and Thames this information is not so readily available and the date of introduction of steam power, if and when it took place, is less clear. In these cases, where paper products continued to be manufactured at the mill, the latest known working date of the mill as a unit is given unless the last use of water power is known from another source.

Although the vast majority of mills recorded in the county were flour mills, paper mills were of considerable importance on the River Wye and individual mills were also involved with paper production at one time or another at Amersham, Bledlow, Buckingham, Chenies, Chesham, Great Brickhill, Iver, Lower Winchendon, Marlow, Marsworth and Taplow. Fulling mills are recorded at Chenies, Chesham, Chepping Wycombe, Denham, Latimer. Medmenham, Newport Pagnell, Newton Blossomville, Taplow, Tyringham and Wend-At Chalfont St. Peter and probably Amersham there was a silk mill and at Iver a A few small mills were concotton mill. structed in the nineteenth and twentieth centuries for special purposes: for example a saw mill was powered from the lake at Wotton Underwood, at Denham a tiny mill was constructed for general farm use including operation as a swede and chaff cutter, and at Wexham a water-powered turbine built c. 1865 powered both corn mill and sawmill. It should be noted that a number of mills changed their function over the course of time, and some were capable of milling more than one product.

To an extent the distribution of watermills complements that of windmills, but in a number of instances both occur in one parish and in fourteen parishes, for example Creslow, Oakley and Fulmer, neither has been recorded. This may in part be due to boundary changes.

Domesday records 135 mills in Buckingham-

shire at 78 places; 38% of the places noted in the survey had mills attributed to them (Darby 1977). Although mills with vertical wheels have been recorded on a number of sites of the Roman period in Britain and a late Saxon example is recorded at Old Windsor, a mill building excavated at Tamworth and dendrochronologically dated to A.D. 855 ± 9 was designed for a horizontally-wheeled mill (Rahtz 1981, and Baillie 1982, 180-195 and 259-260) and small mills of this kind operated recently in Scotland and Ireland. Either type of mill may thus be indicated by the Domesday entries. Both would be accompanied by earthworks such as mill ponds and leats and in the absence of a mill building the survival of these earthworks often provides a useful clue to the former existence of a mill site, as may the distribution of stone fish-basket weights (Mynard 1979).

Several mill buildings survive in the county, including some still used as mills such as Walton, Aylesbury. However the original water-powered machinery is believed to have been removed from the interior of all with the exception of Castlethorpe, Tingewick, Thornborough and Ford End Mill at Ivinhgoe, which is currently undergoing restoration. This mill is occasionally open to the public.

The gazetteer, despite a great deal of work, remains a preliminary statement, and supplementary information and corrections would be For those undertaking further welcomed. research, attention should be drawn to the Simmons Collection in the Science Museum Library, London, which incorporates unpublished Buckinghamshire material, based largely on that collected by Mr. Stanley Freese, and which is not otherwise readily available. Finally, acknowledgement should be made to the many members of the County Museum Archaeological Group who contributed to this survey, in particular to the following who have been responsible for its final format; Kathy Edmonds, Joan Elding, Margaret Gornall, Joyce Mellor and Marjorie Whiteman. addition Andrew Pike has made many useful comments and provided a number of references.

Michael Farley

BIBLIOGRAPHY

Baillie, M.G.L., 1982. Tree-ring dating and Archaeology.

Darby, H.C., 1977. Domesday England.

Mynard, D., 1979. 'Stone weights from the rivers Great Ouse, Ouzel, Nene and Tove', Recs. Bucks 21, 11-28.

Petchey, M.R., 1981. 'The Watermill' in MKDC Annual Report on Archaeology, CBA Group 9 Newsletter, 11, 50-52.

Rahtz, P.A., 1981. 'Medieval Milling', in Crossley, D.W., ed., *Medieval Industry* (CBA Res. Rept. 40), 1-15,

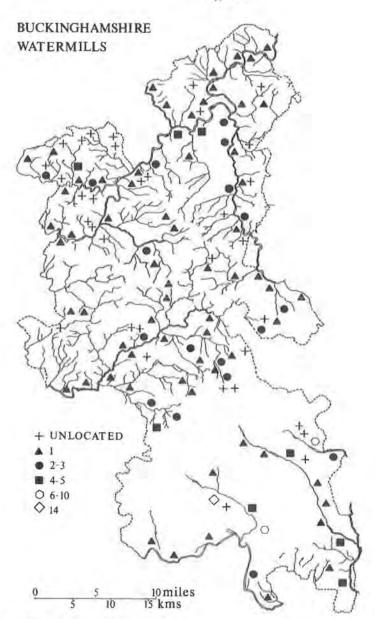
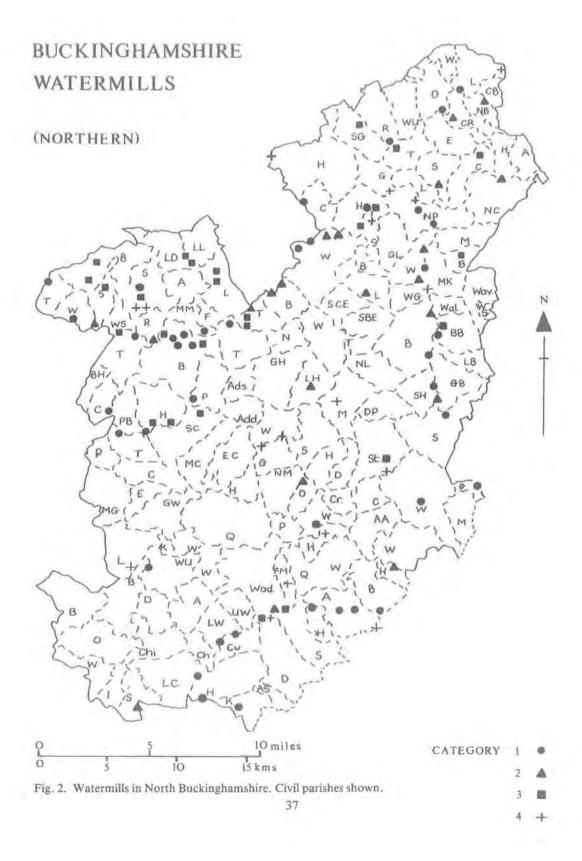


Fig. 1. Distribution of Buckinghamshire watermills.



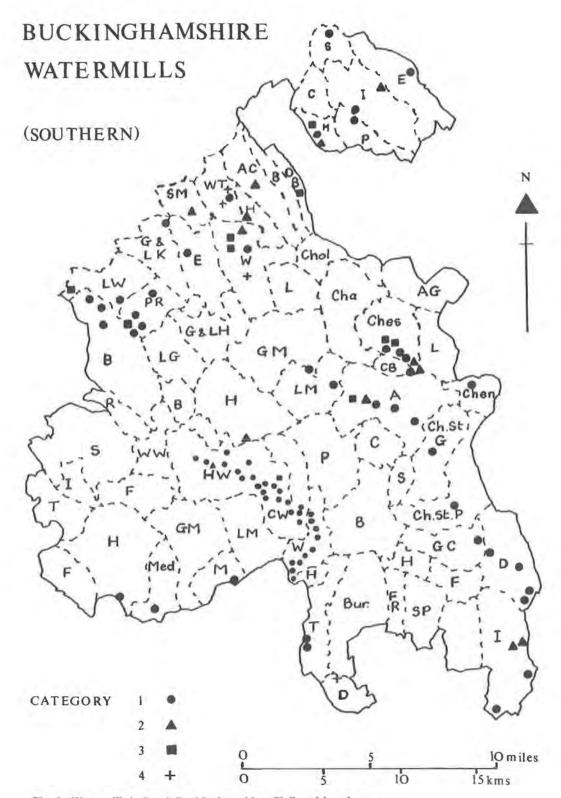


Fig. 3. Watermills in South Buckinghamshire. Civil parishes shown.

GAZETTEER

Parish		N.G.R.	Cate- gory	Museum Ref.	Earliest Date	Latest Date
Amersham	A	SU 9531 9753	1	2871	c.1600	1935
	В	SU 9758 9628	î	2871	1768	c.1930
	C	SU 9640 9713	1	2872	1504	1887
	D	SU 944 979	2	4211	13th cent.	1768
		30 944 919				
	E	(Damindan 2	3	1453	1303	1430
CHO.		(Domesday - 3			1006	1005
Aston Clinton		SP 879 117	2	4628	1286	1825
		(Domesday - 1	in Asto			2070
Aylesbury	A	SP 8139 1369	1	0313	Early 15th cent.	
	В	SP 8275 1387	1	2857	1768	1915
	CI	SP 841 121	4	5170	-	5
		(Domesday - 2	in Ayle	sbury)		
Beachampton	A	SP 764 374	2	1983	1285	1814
	В	SP 775 380	2	2843	1285	1768
		(Domesday - 1	in Bead			
Biddlesden	A		31			10000
	В		31	5139		c.1278-9
	-	(Domesday - 2	in Ride	llesden)		
Bierton with Broughton		SP 8433 1370	1	2855	1296	1928
Siciton with Broughton		(Domesday - 1				1720
Bledlow-cum-Saunderton	A	SP 7788 0406	in Dici	2862	1264	1876
sieulow-cum-saunderton	B2	SP 7700 0400	1			
			1	2863	pre 1768	1920
	C	SP 7960 0209	1	2850	1212	1914
	D	SP 7687 0437	1	2859	pre 1743	1862
0.484.0	100	(Domesday - 1				
Bletchley	A	SP 885 360	2	3534/	1086	1863
				3732		
	В	SP 8831 3293	1	3522/	1228	1939
				3733		
		(Domesday - 1	in Sim	oson: 1 in	Water Eaton)	
Bow Brickhill	A		3	3546/	1208	1526
27.0.000000	-55		4	3673	2272	24,000
	В	SP 8903 3498	1	3961	c.1675	c.1750
		(Domesday - 2	-			0.1750
Brill		SP 650 119	4	5141		
Billi		(see also Wotte		-		-
Daniel Marie Marie		(Domesday - 1			1.447	1600
Broughton (Milton Keynes)		-	3	3540/	1447	1623
		22 10 10 10 10 10		3822		
State Park		(Domesday - 1		ughton)	444 77.7	3239
Buckingham	A	SP 7051 3336	1)		15th cent.	1924
	B	Ye.	3 }	2838	16th cent,	1.0
	C	A. L.	37		17th cent.	
	D	SP 6946 3351	1	2842	14th cent.	1911
Formerly Weston Turville Formerly Princes Risborough				100	7 700 1000	

³⁹

Parish		N.G.R.	Cate- gory	Museum Ref.	Earliest Date	Latest Date
Buckingham (cont.)	Е	SP 6936 3374	1	1938	1574	1915
		(Domesday - 1	in Buck	(ingham)		
Burnham/Dorney		SU 927 797	4	4049	1260	1548
		SU 9430 8134	- 1	4050	1268	1875
		(now Slough, B	erks)			
		(Domesday - 2		nham)		
Castlethorpe		SP 7895 4450	1	2832	1550	1915
Chalfont St. Giles		SU 9878 9407	1	2874	1247	1887
arms the an arm		(Domesday - 3	in Chal		iles)	
Chalfont St. Peter		TQ 0008 9098	1	2895	1291	1887
		(Domesday - 1	in Chal			2001
Chenies	A	TQ 0150 9871	1	2876	12th cent.	c.1914
	В	SU 9979 9860	1	2875	1323	1335
Chepping Wycombe	A	SU 9042 9012	1	2879	1235	1862
chopping trycomer	В	SU 9014 9079	1	2877	1483	1935
	C	SU 8999 9056	1	2279	1682	1894
	D	SU 9027 9036	1	2878	1767	1970
	E	SU 8990 9104	1	4444	1725	1960
Chesham	A	SP 9789 0026	î	1766	17th cent.	1935
Circanani	В	SP 9695 0039	1	1831	17th cent.	1935
	C	SP 9646 0072	1	1832	17th cent.	1903
	D	SU 984 994	2	1844	1310	1864
	E	SP 9607 0103	1	1842	1768	pre 1864
	F	SU 980 997	2	2202	1323	1842
	G	30 900 991	3	1914	c.1148	1579
	Н		3	5157	c.1166	1322
	п	(Domesday - 4	_		2.1100	1322
Chesham Bois		(Domesday - 1 i above)			probably C	hesham D or E
Chetwode		SP 6464 2840	1	5137	1785	1814
		(Domesday - 1	in Chet			
Chicheley			3	1480	14th cent.	
Clifton Reynes		SP 8972 5082	2	4805	1544	1768
220000000000000000000000000000000000000		(Domesday - 11				
Cuddington		SP 7290 1105	1	2839	1588	1935
Denham	A	TQ 0442 8671	1	2893	1388	1892
***************************************	В	TQ 0518 8483	1	2894	1303	1915
	Č	TQ 0506 8473		4372	1370	1911
	D	TQ 0260 8754	1	5193	c.1820	mid 20th cent.
		(Domesday - 2			0,1020	THIS EXPLY SELECT
Dinton-with-Ford & Upton		(Domesau)		5138		
Dinion with 1 ora & Opton		(Domesday - 1	in Dint	4144.31		
Drayton Beauchamp		(Domesta)	3	5140	1311	
		SP 9826 1915	1	2896	1270	1939
Edleshorough		DI 7040 1717		2000	A 44 7 54	4,7,3,7
Edlesborough		(see also Ivingh	oe Ri			
Edlesborough		(see also Ivingh (Domesday - 2		shorough		

Parish		N.G	.R.		Cate- gory		Earliest Date	Latest Date
Emberton		SP	883	504	3	5284	1276	
Farnham Royal				8021	1	2892	1560	c.1868
a drimain recyal				ugh, B		2072	1500	2.1000
						ham Roya	d)	
Fleet Marston			777		4	0658	pre 1694	
Gayhurst			8536		4	1339	1279	17th cent.
					in Gay		350	3 1000 30000
Gerrards Cross (formerly)	Iver)			8855	1	1407	1348	1825
Granborough					and B			
Great Brickhill	A.	SP	8920	2934	2	2335	1251	1824
	В	SP	8855	3087	1	2001	1610	1939
		(Do	mesda	ay - 2	in Grea	at Brickhil	1)	
Great and Little Kimble				0922	1	0388	1285	1928
		(Do	mesda	ay - 1	in Littl	e Kimble)		
Great Missenden		SU	9085	9950	1	2844	13th cent.	1887
Grove		SP	9219	2262	1	0044	1197	1824
Haddenham		SP	7196	0723	1	4064	1814	1967
		(Do	mesda	ay - 2	in Had	denham)		
Halton		SP	865	094	2	5158	1768	1798
		(Do	mesda	ay - 1	in Halt	on)		
Hambleden		SU	7844	8503	1	0866	1236	1931
		(Doi	mesda	ay - 1	in Han	ibleden)		
Hanslope		SP	768	478	4	5142	1279	-
Mark Control		(Do	mesda	ay - 1	in Han	slope)		
Hardwick			801		4	5038	Late 13th cent	
Hartwell		SP	7935	1414	1	4096	1315	1928
		(Do	mesda	ay - 1	in Har	twell)		
Haversham-cum-Little	A	SP	8383	4354	1	2831	1768	c.1880
Linford	В	SP	834	427	3	5009	15th cent.	c.1764
	C	-			3	5017	14th cent.	
		(Do	mesda	ay - 1	in Hav	ersham; 1	in Little Linfor	d)
Hedsor		See	Woo	burn (G and I	H		
High Wycombe	A	SU	8705	9276	1	2278	1185	1928
	B	SU	8771	9240	1	2868	1411	1928
	C	-			3	5171	1200	1235
	D	SU	8790	9212	1	2880	1759	1935
	E	SU	8746	9260	1	2881	1346	1931
	F	SU	8653	9290	1	2882	1185	1931
	G	SU	8600	9339	1	1220	1596	1899
	H			9315	1	2412	1250	1887
	1			9155	1	2484	1740	1900
	J			9195	1	2864	1133	c.1898
	K			9220	1	2865	1748	1928
	L 3			9415	1	2866	1311	1849
	M 3			9384	2	1208	1505	1915
				9400	1	2867	1681	1903
	03	SU	8550	9363	1	2869	1717	1883

Parish		N.G.R.	Cate- gory	Museum Ref.	Earliest Date	Latest Date
High Wycombe (cont.)		(Domesday - 6	in High	h Wycomb	e; 3 in West W	vcombe)
Hillesden		SP 695 274	3	5143	Late 13th cent.	-
		(Domesday - 1	in Hille	esden)		
Horsenden		See Longwick-	cum-Ilr	ner C		
Hughenden		SU 864 950	2	4497	1279	1832
Hulcott		SP 8565 1709	2	1979	1322	1768
Iver	A	TQ 041 815	2	2829	c.1547	pre 1850
	В	TQ 0484 7942	1	2834	1544	1903
	C	TQ 048 814	2	2830	1230	c.1865
	D	TQ 0288 7715	1	2891	1274	1903
		(Domesday - 3	in Iver		27.57	
Ivinghoe	A	SP 9408 1650	1	0464	1231	present
	В	SP 9625 1843	2	5176	122	c.1768
		(see also Edlesh				
Kingsey		SP 7402 0637	1	0632	late 13th cent.	1895
Latimer		See Chenies B	and Ch			
	A	SP 9054 5249	1	2826	1246	1939
	В	SP 9379 5427	4	4797	late 13th cent.	1323
	C	DE 2012 5421	900	me as B)	inte 15th cent.	1323
		(Domesday - 2				
Leckhampstead	A	(Domesday 2	3	5144	1205	1279
	В	East of 1	3	5145	1279	18th cent.
		(Domesday - 1	V			Total cont.
Lillingstone Dayrell	A	(Domesday - 1		mampatea	1288	1610
	В		31	5154	1610	1706
Little Brickhill		1	3	5285	1315	17th cent.
Little Horwood		SP 7922 3092	2	0081	13th cent.	1824
Little Marlow		SF 1922 3092	4	5172	13th cent.	1024
Little Mariow		(Domesday - 1	in 7 3001			-
Little Missenden		SU 9278 9890	1		1352	1920
		SP 7123 0867	1	2870 4059	L C. L. C.	1920
Long Crendon		(Domesday - 1			17th cent.	1924
Longwick over Heros						1020
and the set of the control of the co	A	SP 7922 0423	1	2860	17th cent.	1939
	B C4	SP 7599 0500	2	2861	1328	1343
,		SP 796 027	4	2322	mid 16th cent.	1813
Part 42 to		(Domesday - 1				1,500
Loughton		SP 833 373	2	3683	c.1204	1599
Lower Winchendon		SP 7380 1208	1	2841	1814	1911
		(Domesday - 1			ndon)	
Ludgershall		SP 658 170	4	5146	1000	
Maids Moreton		SP 7170 3439	1	2837	1279	1915
24.4		(Domesday - 1				4500
Marlow		SU 8554 8612	1	2890	13th cent.	1941
		(Domesday - 1	in Grea	at Marlow		

Parish

4. Formerly Horsenden

Parish		N.G.R.	Cate- gory	Museum Ref.	Earliest Date	Latest Date
Marsworth	A	SP 919 140	2	2225	1768	1862
	В	SP 9158 1437	1	1263	1292	1825
	C		3	5163	1571	-
		(Domesday - 3				
Medmenham		SU 8082 8439		4544	pre 1263	pre 1887
Milton Keynes/		SP 883 377	4	3526/	pre 1313	pre 1446
Woughton on the Green				3730	£,	\$25 (E.M.) 5
Woughton on the Green		(Domesday - 1	in Milt)	
Monks Risborough		See Princes Ri				
Moulsoe		-	-	5147	10	1.0
112041000		(Domesday - 1	in Mor			
Mursley		SP 8112 2814	4	1655	1252	1349
Newport Pagnell	A	SP 8843 4265	1	2833	pre 1539	1824
14.1. post 2 mg. 141	В	SP 8764 4415	1	4874	1479	1899
	C	SP 876 435	4	4677	1622	
	-	(Domesday - 3				
Newton Blossomville		SP 9261 5166	2	1275	17th cent.	1811
rewion biosson in		(Domesday - 1				1011
North Crawley		SP 936 452	2	4788	1211	
North Clawley		(Domesday - 1				
Olney		SP 8905 5088	1	2827	1824	1939
Onley		(Domesday - 1			1024	1232
Oving/North Marston		SP 7843 2369	2	1322	1291	
Padbury		SP 7095 2995	1	2845	1768	1923
Fadoury		(Domesday - 1			1700	1923
Pitstone		SP 9424 1605	1	1264	1231	1911
Preston Bissett		SP 6740 2680	1	2847	1252	1920
Fleston bissett		(Domesday - 1				1920
Deimana Diahanassah	A	SP 7988 0339	in Fies	2858		1939
Princes Risborough	A			777.0	early 17th cent.	
	B C ⁵	SP 8018 0259		2856	1317	1939 1915
	6	SP 8100 0458	1	2848	1768	1915
		(see also Long				
n dd:		(Domesday - 1				1911
Radclive		SP 6771 3385	2	2840	1243	1911
D		(Domesday - I			1620	1002
Ravenstone		SP 8546 4861	1	2828	1620	1883
OL 111		(Domesday - 1			1602	1014
Shabbington		SP 667 065	2	5148	1683	1814
Ch-life -		(Domesday - 1	1		1055	444
Shalstone			3	5149	1255	1416
Shenley Brook End		*	-	3523/	-	
				3791	D1 1 1	
		(Domesday - 2	in Wes	tbury Mai	nor, Shenley)	
OV 4		CD 000 1-1		40000	10.10	
Sherington		SP 883 454 (Domesday - 1	2	4772	1240	c.1284

Slapton		SP 9369 2139	1	2346	1291	c.1885				
Soulbury	A	SP 8966 2847	1	2017	1550	1907				
Sodibury	В	51 6700 2047	3	5181	1550	pre 1862				
	D	(Domanday 2				pre 1002				
Teamer and the contract of the		(Domesday - 2	4		1226	1771				
Stantonbury	A	SP 8348 4276		3803	pre 1326	1721				
	В		ne as A		1653	1721				
	C		ne as A		1653	1721				
	D		ne as A		1721					
and the Company of th		(Domesday - 1	and the second							
Steeple Claydon		SP 695 274	3	5150	13th cent.	1556				
Stewkley	A	SP 851 239	4	5151	1249	-				
The second second	В	1	3	0418	1638	-				
Stoke Goldington			3	4539	1235	-				
Stoke Hammond		4	3	5152	1610					
		(Domesday - 1	in Stok	e Hammo	nd)					
Stoke Mandeville		SP 837 098	2	2846	1628	1853				
		(Domesday - 1	in Stok	e Mandev	ille)					
Stoke Poges		SU 968 804	2	5166		c.1847				
		(now Slough, Berks)								
		(Domesday - 1 in Stoke Poges)								
Stowe	A	SP 6696 3773	1	5212		1935				
310110	В	SP 6666 3640	4	5213		1233				
	C	SP 6700 3585	4	5214	186	- 3				
	D	SP 678 370	3	5215	1226	1718				
Гaplow	A	SU 9043 8199		3213	1304	1864				
apiow	В	SU 9043 8199	11	4411	1304					
Phanel annuals	D			2026		1939				
Thornborough		SP 7350 3535	1	2836	1240	1940				
pl.		(Domesday - 1		rnoorougn		1050				
Thornton	A	SP 751 364	2)		1242	1850				
	В		3 }	5153	-	-				
	C	24	3'	T. Carlotte	-	-				
40.545		(Domesday - 1			32270	0.000				
Fingewick		SP 6630 3405	1	2458	1291	1966				
		(Domesday - 1			Art a	0.300				
Turweston		SP 6007 3803	1	4909	1302	1907				
		(Domesday - 1	in Turv	weston)						
Twyford		SP 6558 2703	1	2535	1321	1903				
Tyringham-with-Filgrave		SP 859 486	3	1357	late 13th cent.	1782				
Waddesdon	A	SP 768 135	2	0855	11th cent.	1640				
	В	SP 765 134	4	4112	1198	1324				
	C		3	5155	18th cent.	-				
		(Domesday - 1								
Water Stratford		-	3	5156	1278	c.1349				
A served becomes as as		(Domesday - 1								
		In comment t		COLUMBIANT	TT/					
Vendover	Δ	SP 871 075	4	5167	1295	1562				
Wendover	AB	SP 871 075 SP 8700 0781	4	5167 4020	1295 1295	1562 1824				



Plate I a Little Woolstone Mill 'North'. 1937 (S.H. Freese). Woolstone-cum-Willen A.




Plate I b Bowden Mill, High Wycombe. 1939 (S.H. Freese), High Wycombe K.




Plate II a Felt washer at Marlow paper mill. 1938 (S.H. Freese).



Plate II b Lord's Mill, Chesham. Pre 1920 Chesham C.

Parish		N.G.R.		gory	Museum Ref.	Date	Latest Date
Wendover (cont.)	D			3	5168	1411	1555
Wendover (cont.)	E			3	5169	1296	16th cent.
	E	(Domesd	ov. 2 i			1290	Tom cent.
Weathern	Α.	SP 6387		2	4027	pre 1263	1824
Westbury	A B				2835	1615	1939
	ь	SP 6193		1		1015	1939
53.F		(Domesd				1146	1020
Weston Turville	A	SP 8615		1	0692	1146	1938
	В	SP 8575		4	4127		
	C	SP 8598		4	4128	-	-
		(see also				e.c.	
and the second second					ton Turvil	le)	
West Wycombe		See High					40.00
Wexham		TQ 0047		1	5203	c.1865	c.1950
						sawmill and cor	
Whitchurch		SP 7998		1	2851	1263	1911
Wing		SP 8752		1	4452	15th cent.	1825
Winslow	A?	SP 756	259	4	5112	16th cent.	
	B?	SP 772	266	4	5113	16th cent.	
		(see also	Granbo	rough	1)		
Wolverton	A	SP 7835	4033	1	3651	1581	1915
	В	SP 7949	4114	1	3515/ 3690	1198	1928
	C	SP 817	423	2	3516/ 3691	late 15th cent.	1837
	D	SP 806	419	2	3801	pre 1813	-
						in Calverton)	
Wooburn	A	SU 9100		1	2883	1819	c.1893
	В			ne as f	or A)	1764	1842
	C	SU 9130		1	2884	1235	1960
	D	SU 9160		1	2885	1631	1919
	E	SU 9080		1	2886	1705	present
	F	SU 9009		1	2887	1730	1922
	G	SU 8978		1	2888	1705	1862
	Н	SU 8962		î	2889	1492	c.1939
	I	SU 8948		1	1188	1724	1940
	j	00 0240		ne as f		1492	1918
	3.	(Domesd				cluding 3 in Lu	
Woodham		SP 704		3	2965	1291	1337
Woolstone-cum-Willen		SP 8766		3	3520/	1316	1920
w ooistone-cum-w men	A				3736	1310	1920
	B?	SP 876	386	2	3518/ 3676		
	C	SP 881	409	2	3540/ 3826	1190	1822
		(Domesd	ay - 1 i	n Grea	at Woolsto	one; I in Little	Woolstone
Wotton Underwood		SP 6765		1	2853	1862	
		(see also					
Woughton on the Green		See Milt		nes)			
The state of the second of		-25	45				